

Applications of FME in the UK Water Industry

John Kreft Senior Engineer, WSP, UK



PRESENTATION AGENDA

Bio

1

2

3

4

WSP & Severn Trent

- Dynamic data management
- Delivering intelligence





Bio

- Geographer
- Regulated water industry
- Asset management
- Data management
- Spreading message of FME:
 - WSP UK Community of Practice
 - 3 month secondment to NZ



WSP and Severn Trent

WSP

Multi-disciplinary, engineering consultancy



Kaikōura Earthquake Emergency, NZ

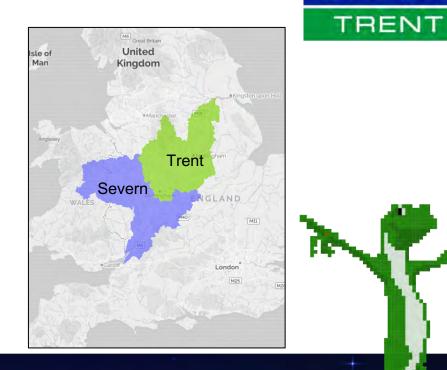
OPUS

Water infrastructure planning & engineering



Severn Trent

- Water supply & waste water services
- Population: 11.3M
- Sewerage assets: 1.4M (56,000km)
- £3.3bn capital investment (2015-20)
- Regulated by Ofwat, delivering outcomes.
- Asset Management Plan (AMP) 5yrs





SEVERN

How can WSP help Severn Trent achieve customer, environment and regulatory commitments?

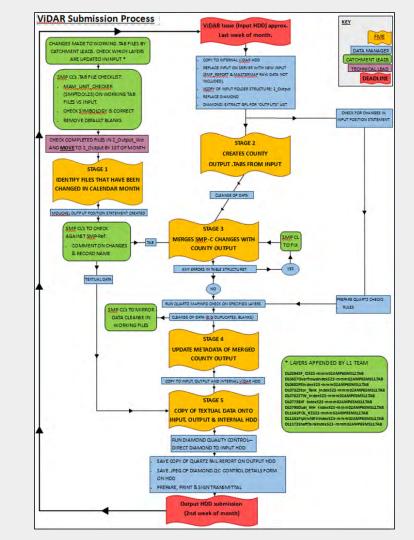
Dynamic data management

900

Virtual Data **Refresh** Cycle

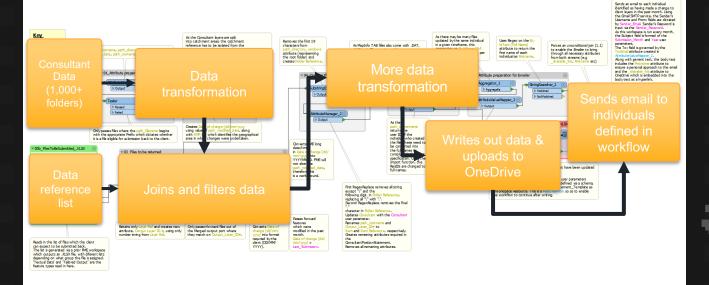
How to manage ever-changing data?

- Identify • Integrate •
 - Validate





Identify changes in data: who, what, when

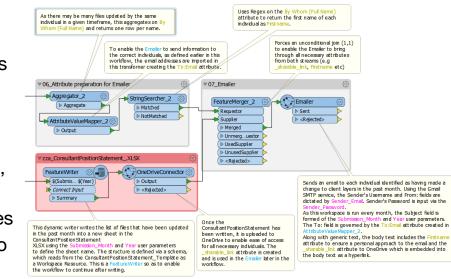




Identify changes in data: who, what, when

- Writes data changes and uploads to OneDrive

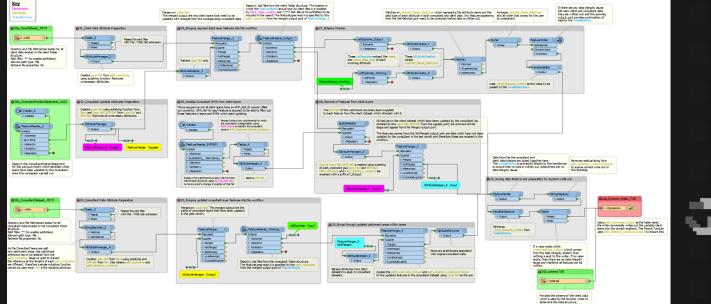
- Merges staff details, enabling Emailer to communicate changes and request more info





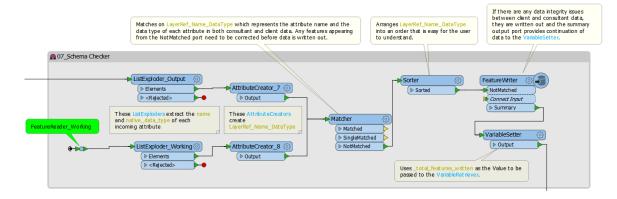


Integrate consultant changes into client data





Integrate consultant changes into client data



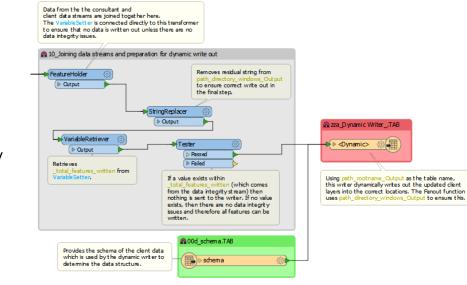
- Compares schemas of consultant vs client data
- Writes list of errors out where applicable
- No. of errors used as VariableSetter, passed to writing section



Integrate consultant changes into client data

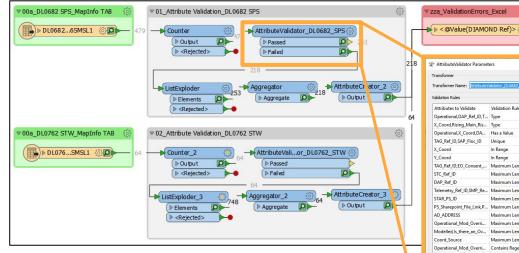
- Only writes data out where no integrity issues.

- Dynamic writer w/ Fanout to correct location





Validate attributes for spec adherence



- Potentially 100,000k attributes to QA

2019-05-08 09:00:15| 1.7| 0.0|INFORM|FME Session Duration: 1.9 seconds.

	neters	
ransformer		
ransformer Name: Attribu	teValidator_DL0682_SPS	
alidation Rules		
Attributes to Validate	Validation Rule	Rule Configuration
Operational, DAP_Ref_ID,	Г Туре	String
X_Coord, Rising_Main_Ris	Туре	Numeric
Operational,X_Coord,DA.	Has a Value	<unused></unused>
TAG_Ref_ID,SAP_Floc_ID	Unique	<unused></unused>
X_Coord	In Range	[280500,497000]
Y_Coord	In Range	[180500,430200]
TAG_Ref_ID,EO_Consent_	Maximum Length	15
STC_Ref_ID	Maximum Length	10
DAP_Ref_ID	Maximum Length	8
Telemetry_Ref_ID,SMP_Ref	e Maximum Length	7
STAR_PS_ID	Maximum Length	25
PS_Sharepoint_File_Link,F	P Maximum Length	254
AD_ADDRESS	Maximum Length	120
Operational_Mod_Overri.	Maximum Length	9
Modelled, Is_there_an_Ov	Maximum Length	3
Coord_Source	Maximum Length	21
Operational_Mod_Overri.	Contains Regex	(?!.*\blLB\b).*\$
AD_ADDRESS,Modelled,T	Contains Regex	^(?!.*\bN/A\b).*\$
Modelled, Operational_M	Contains Regex	^(?!.*\bUNK\b).*\$
	T Contains Regex	^(?!.*\bNF\b).*\$



...efficiency saving: time and cost.

Removes laborious activities from workforce. Ensures QA and adherence to client spec. Enables time to think smarter!

Delivering Intelligence

A need to prioritise investment

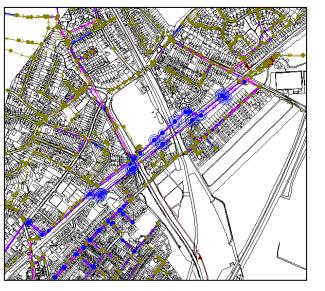
- Maintain network serviceability
- 'We will safely take your wastewater away'
- Target high consequence of service failure





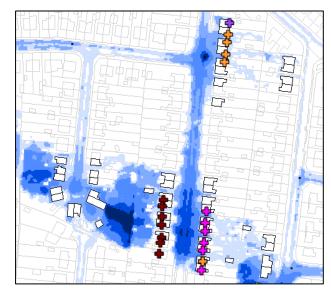






A) 1D flood volume output from hydraulic model

B) 2D representation of flow paths and depths, predicting detriment



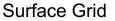
How do we get from A to B?

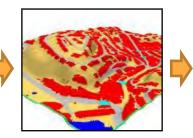
0

An irreplaceable tool: Pre-process



Торо

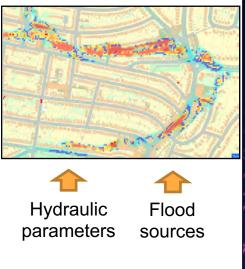




```
2D model
```

DTM

Flood Risk Mapper software



An irreplaceable tool: Visualisation

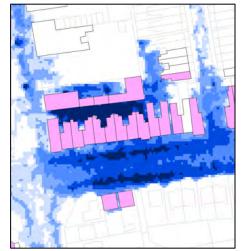
1 in 1 Year rainfall event

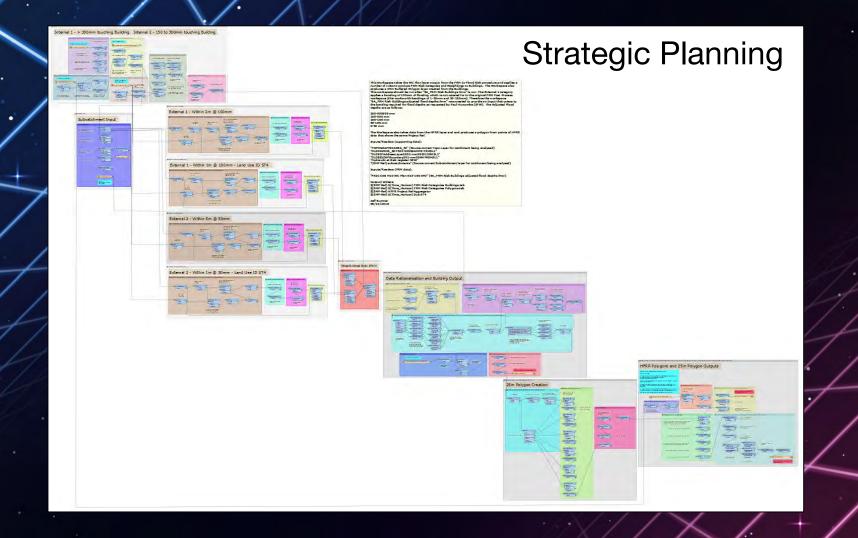


1 in 10 Year rainfall event



1 in 40 Year rainfall event





Strategic Planning

- Identify predicted flooding 'clusters' to target capital investment at strategic level.

Predicted I 1	Predicted 12	Predicted E 1	Predicted_E_2	Predicted E 1 ST4	Predicted E 2 ST4	L1_Score	12 Score	E1.Score	E_2_Score	E 1 ST4 Score	E 2 ST4 Score	Total_FRM_Score
105	107	29	101	85	52	256.62	81.855	19.111	17.574	56.015	9.048	440.223
55	1,23	68	94	172	151	134.42	94.095	44.812	16.356	113.348	26.274	429.305
88	75	78	118	3	1	215.072	57.375	51,402	20.532	1.977	0.174	346.532
77	94	40	76	58	35	188.188	71.91	26.36	13.224	38.222	6.09	343.994
47	88	148	243	0	0	114.868	67.32	97.532	42.282	0	0	322.002
69	78	105	125	0	0	168.636	59,67	69,195	21.75	0	0	319.251
61	84	108	143	0	0	149.084	64.26	71.172	24.882	0	D	309.398
63	86	10	9	103	70	153.972	65.79	6.59	1566	67.877	12.18	307.975
51	70	71	94	29	22	124,644	53.55	46.789	16356	19.111	3.828	264.278
35	53	88	126	41	37	85.54	40.545	56.674	21.924	27.019	6.438	238.14
29	50	100	223	20	9	70.876	38.25	65.9	38.802	13.18	1.566	228.574
16	66	143	187	8	1	39.104	50.49	94,237	32.538	5.272	0.174	221.815
20	42	107	395	D	D	48.88	32.13	70.513	68.73	0	a	220.253
40	50	81	90	0	0	97.76	38.25	53,379	15.66	0	0	205.049
26	57	317	117	0	0	63.544	43.605	77.103	20.358	0	0	204.61
46	57	42	52	0	0	112:424	43.605	27.678	9.048	0	0	192.755
40	50	73	44	0	0	97.76	38.25	48.107	7,656	0	0	191.773
33	56	80	72	0	0	80.552	42.84	\$2.72	12.528	0	0	188.74

